



Winter Flounder and Waquoit Bay: A History of *MarineFisheries*Research in the Reserve and Beyond



Waquoit Bay NERR
Research at the Reserve
Coffee House Series
April 16, 2015
Falmouth, MA











Why did I get into this field?

The natural world amazes me!

I love fieldwork...

And... I can't wait to see what's in the bag!





Arne Howe – Former MarineFisheries Senior Biologist

He worked over 35 years for the DMF and began the seine and trawl surveys we still conduct today.

Arne is also responsible for a large body of work used to manage winter flounder and understand the needs of this species.



Winter Flounder Life History Understanding Pre-1970

- Most authors focused on early life history and the fisheries.
- Seasonal migrations understood.
- Wide-scale tagging work not yet published.
- Unit stock not defined for resource in US waters.



	(CATCH	H BY	STA	TE	(SEVERA	L RECEN	T YEARS)	× 103 lbs
YEAR MAINE MASS. R.I. CONN. N.Y. N.J. TOTAL									
1955	165	935	9,324	1,475	878	536	40	13,188	
	%	7.1	70.7	11.2	6.6	4.1	0.3		
1959	Ibs	342	12,041	2,264	857	1,310	74	16,917	
	%	2.0	71.2	13.4	5.1	7.7	0.4		
1961	Ibs	158	14,342	2,036	980	1,695	153	19,384	
	%.	0.8	74.0	10.5	5.1	8.8	0.8		
1963	Ibs	456	13,744	2,925	984	1,843	185	20,174	
War.	%	2.3	68.1	14.5	4.9	9.1	0.9		
1966	lbs	96	23,099	4,309	831	3,259	438	32,032	
	%	0.3	72.1	13.4	2.6	10.2	1.4		



Winter Flounder Life History



- Important Species to Commercial and Recreational Fisheries
- Medium-sized (31-38 cm) "right-eyed" flatfish inhabiting coastal waters
 - Most abundant from the Gulf of St. Lawrence to New Jersey
- Spawn adhesive demersal eggs near and inside coastal embayments and on offshore banks.
 - Larval period is short, average of 2 months
- Age-0 fish depart estuaries after first summer for deeper shelf waters

MarineFisheries Winter Flounder Research



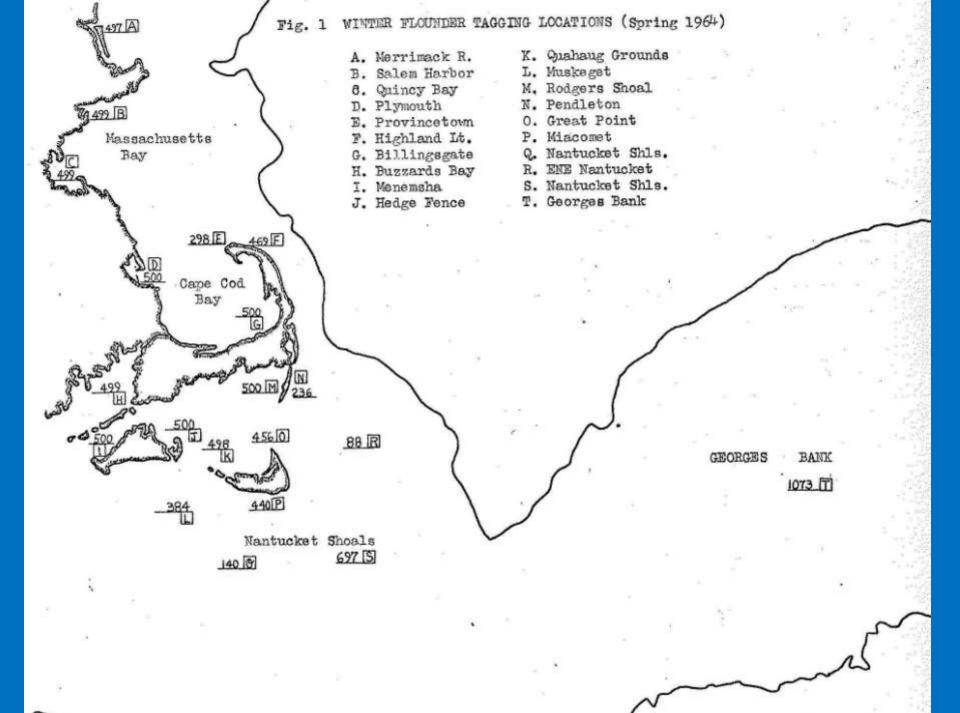
Population Structure: 1960 - 1967

DMF biologists Arne Howe and Phil Coates organized a tagging study.

Goal to document migration, growth and mortality of winter flounder off MA.

12,151 winter flounder were tagged in the program with 4,400 returns through 1971.





Tagging results delineated three distinct population units:

- 1. Gulf of Maine
- 2. Southern New England / Mid Atlantic
- 3. Georges Bank
- with limited immigration and emigration
- between groups.

A STUDY OF THE MARINE RESOURCES of the WAQUOIT BAY - EEL POND ESTUARY

John R. Curley, Robert P. Lawton John M. Hickey and John D. Fiske

1967 – 1968 Waquoit Bay was studied under the Estuarine Research Program

Monograph Series Number 9

Division of Marine Fisheries

Department of Natural Resources

The Commonwealth of Massachusetts

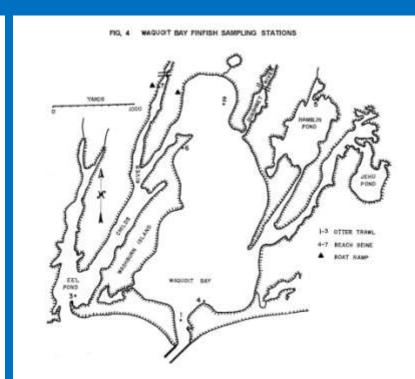
1960's 1970's DMF Estuarine Monograph Series

- Waquoit Bay was 1 of 17 estuaries surveyed.
- Monthly water quality, contaminate, and finfish and sampling.
- Additional shellfish and saltmarsh resource mapping and fisheries statistics gathered and reported.



PLATE 1.

The Waquoit Bay — Eel Pond Estuary (Ben Harrison).



Estuarine studies reinforced the importance of these systems to spawning and juvenile recruitment.



- Four projects conducted from DMF research vessel F.C. Wilbour as well as estuarine work via skiff trawls and beach seining.
- 1. Investigation of Offshore Winter Flounder Spawning.
- 2. Assessment of Recruitment of Estuarine Winter Flounder to the Offshore Fishery
- 3. Meristic Stock Identification
- 4. Development of a Sampling Method for Estimating Winter Flounder Year Class Abundance




- 1. Investigation of Offshore Winter Flounder Spawning.
- Benthic egg / ichthyoplankton sled tows low incidence of eggs / larvae in sound.
- Surface and oblique ichthyoplankton tows decreasing abundance of larvae seaward of estuary inlets.
- Concurrent sampling for adults with a bottom trawl lacked spawning fish in season.
- 2 M beam trawl hauls found YOY in only 9 of 102 tows made in the sound.



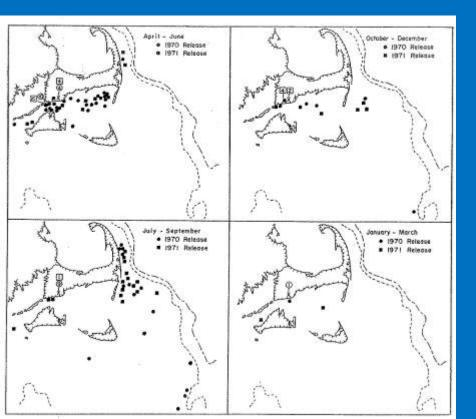








- 2. Assessment of Recruitment of Estuarine Winter Flounder to the Offshore Fishery
- Waquoit Bay served as the primary study site for this project.
- A skiff trawl was used to collect fish for tagging during March and early April 1970-71.
- Flounder 25-35 cm were tagged and returns from sportfishermen and commercial draggers were collected with a reward for returns of 1\$ for a tag and \$2 for a fish with tag attached. 1,288 fish were tagged with Petersen Discs.







Results of analysis predicted that recruits from Waquoit Bay provide less than 1% of the total number of fish required to maintain equilibrium catch for this fishery.





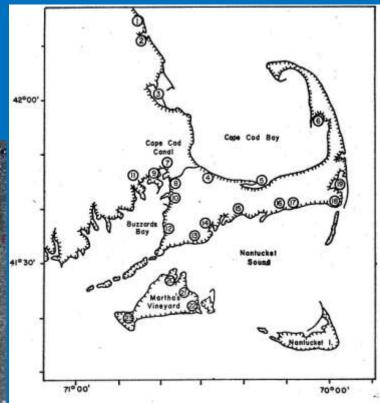
3. Meristic Stock Identification

Nineteen estuaries were sampled via seine and ~100 YOY from each locale were gathered and dorsal and anal fin rays were counted. (5,322 fish!)

Fin ray differences delineated three distinct groups within the study area.

Idea of individual estuary spawning groups begins to gain acceptance.









4. Development of a Sampling Method for Estimating Winter Flounder Year Class Abundance

Waquoit Bay served as a primary study site where trials were conducted to determine the correct time of year and design for a winter flounder recruitment survey.



Nantucket Sound Studies Reinforced:


- 1. Stock delineations (through tagging).
- 2. Understanding of spawning habitat.
- 3. Fine scale understanding of juvenile habitat use in estuaries.

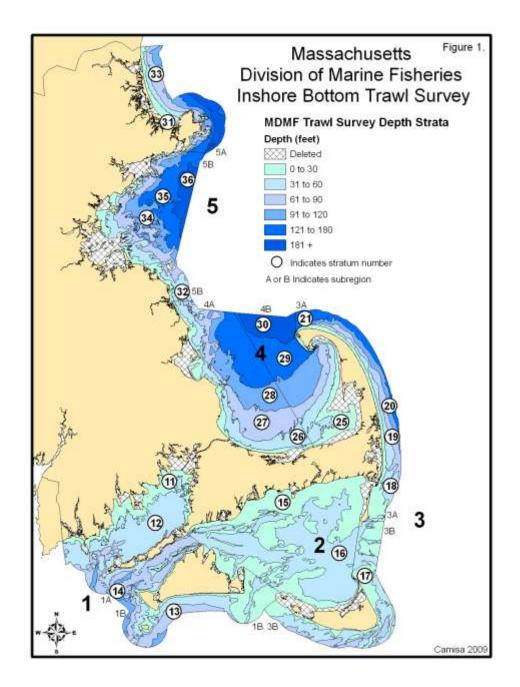
THEN... a need for population monitoring of winter flounder and other marine species could wait no longer...

Trawl Survey



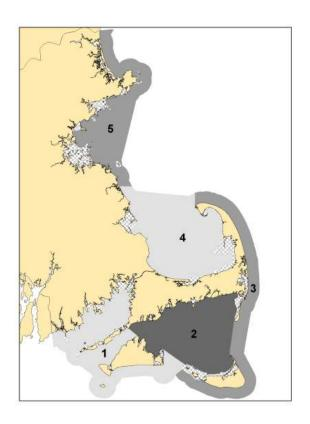






Survey Area

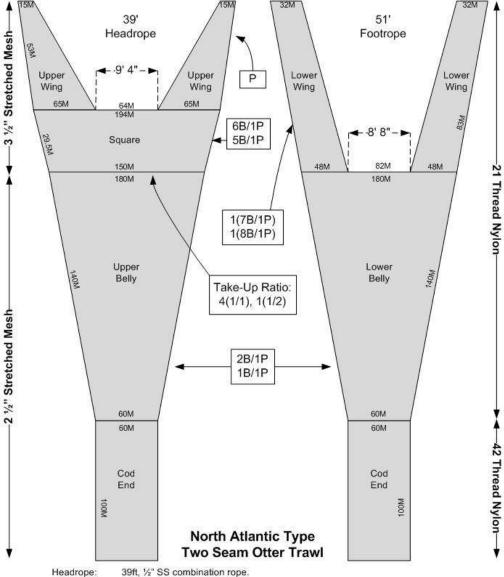
- 5 Geographic Regions
- 6 Depth Zones
- 23 Strata



Massachusetts Division of Marine Fisheries
Inshore Bottom Trawl Survey Net Plan

39'
Headrope

51'
Footrope



Headrope: 39ft, ½" SS combination rope. Footrope: 51ft, ½" SS combination rope. Sweep: 51ft, 3/8" Trawlex chain with 3½"

51ft, 3/8" Trawlex chain with 3½" rubber discs. Seized to FR at 18" intervals with 3/8" shackles and 2" ID, 5/16" steel rings.

Floats: 7, 8" diameter double-becket aluminum trawl floats.

Bridles: Top legs – 60ft, 3/8" wire; Bottom legs – 63ft, 3/8" Trawlex chain.

Doors: Tomkiewicz flat trawl doors, 40" x 72", double shoed, 325 lbs each.

Cod End: Liner - ¼" knotless nylon; Rings – ¼" SS 2" ID; Chaffer - 1/2 of a cod end, running gore to gore, extending 1 mesh beyond the rings.

CAMISA 2009

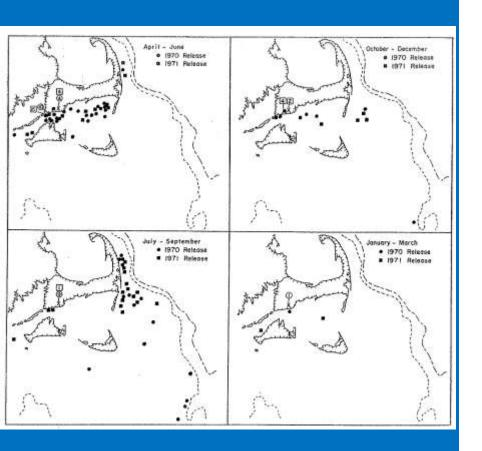


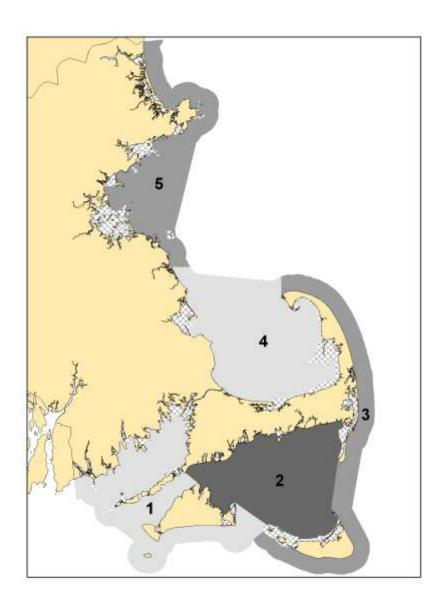
The sampling gear design has remained unchanged since 1978.



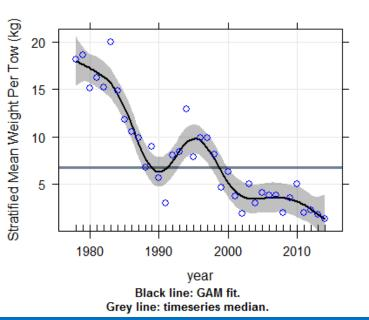
Data Collected

- All fishes separated by species.
- A subset of crustaceans and finfish species separated by sex.
- All catch components are weighed.
- A representative sample of each finfish species and select invertebrates are measured for a length frequency.
- Priority species are sampled for age structures, as well as sex and maturity observations.

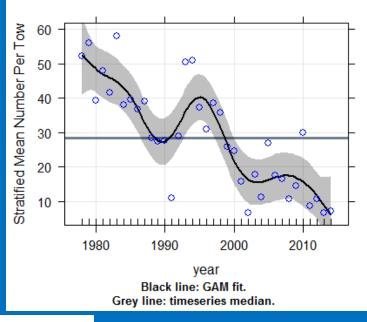


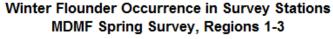


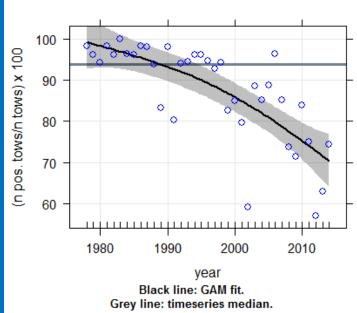
Winter Flounder Biomass
MDMF Spring Survey, Regions 1-3

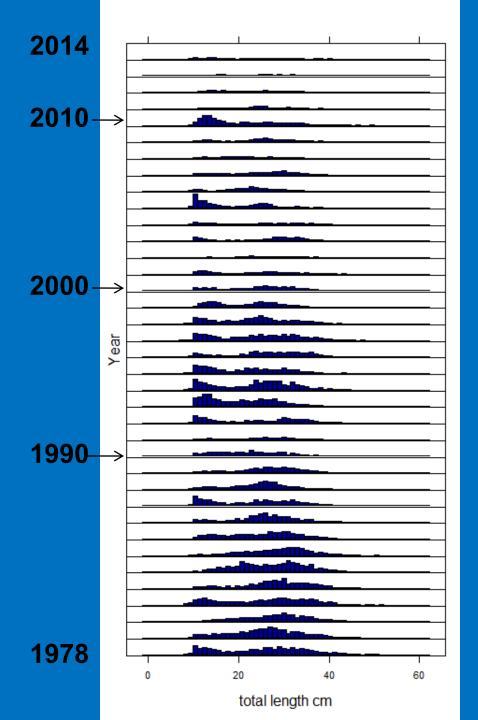


Winter Flounder Abundance MDMF Spring Survey, Regions 1-3

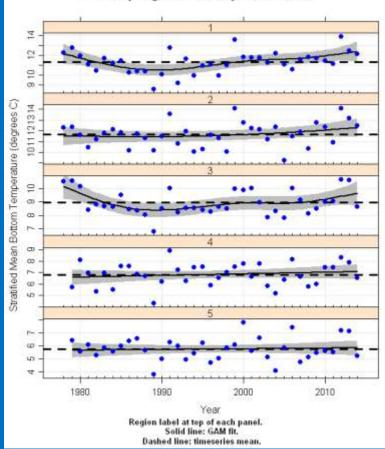




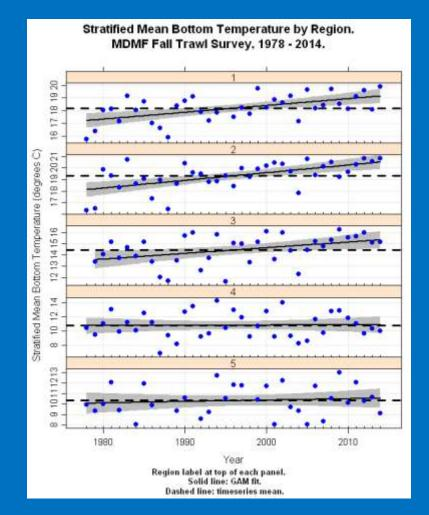




Stratified Mean Bottom Temperature by Region. MDMF Spring Trawl Survey, 1978 - 2014.



Trawl Survey Mean Bottom Temperatures, Spring and Fall

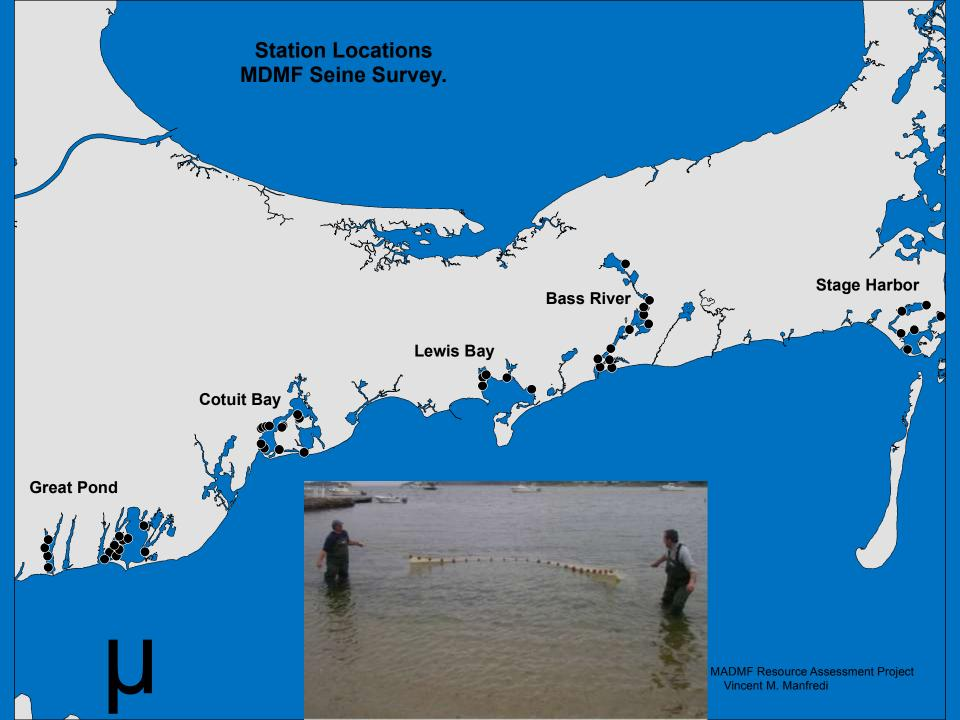


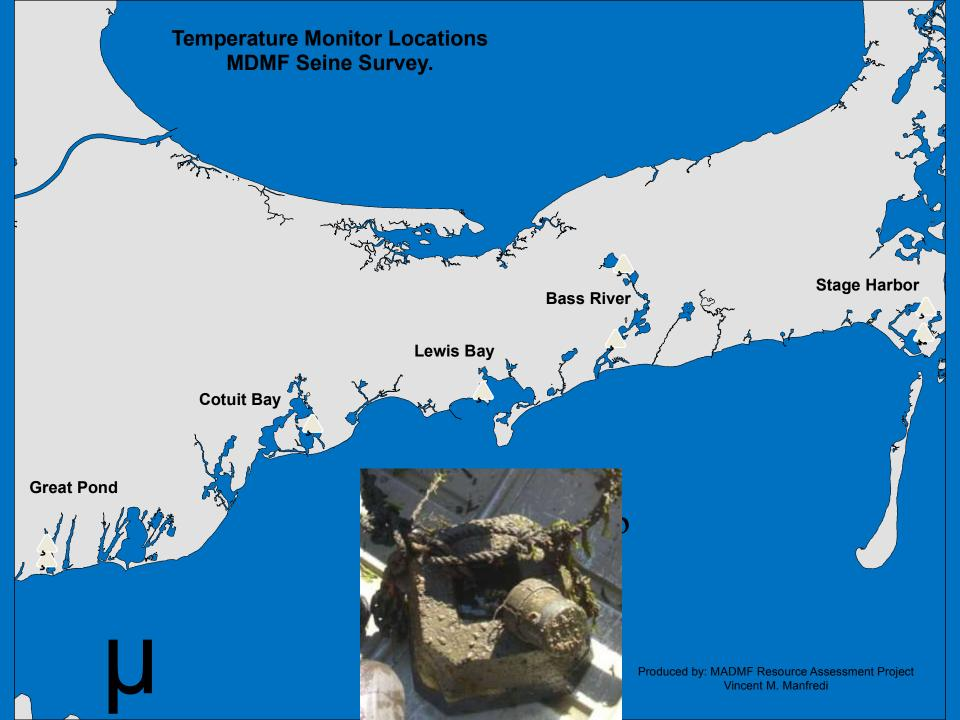
Seine Survey



Seine Survey Design/Protocols

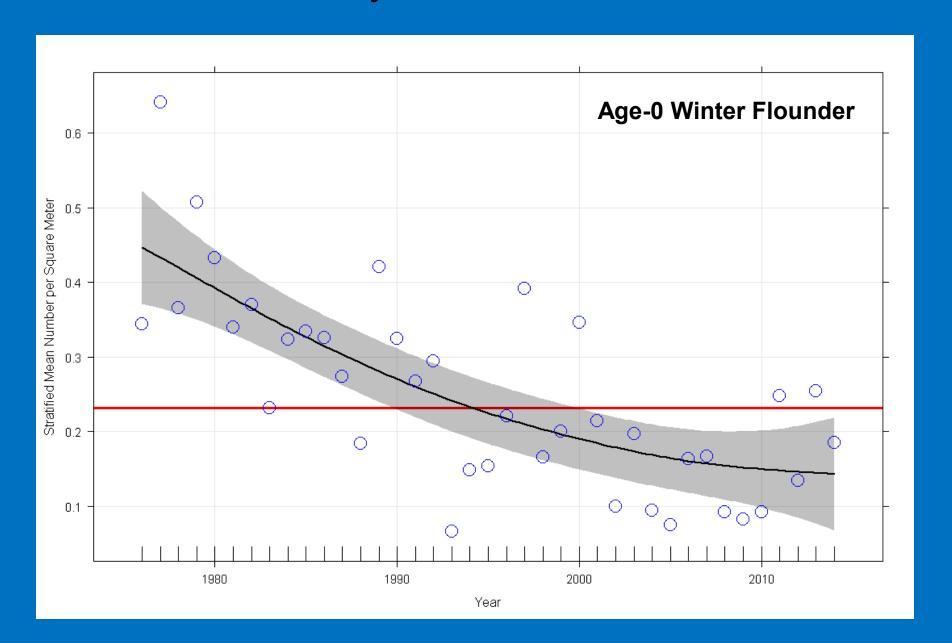
- 49 stations in 6 estuaries (Waquoit / Eel Pond is 1 of the 6).
- Mid-June through Mid-July.
- Fixed stations from survey inception with minor changes.
- Sampling from +/- 2 hrs around high tide.
- 6.4 M (21') distance is measured to yield area swept.
- All commercially and recreationally important species are counted. Other species noted for presence.
- Temperature monitors deployed year-round in five estuaries since December 2006.

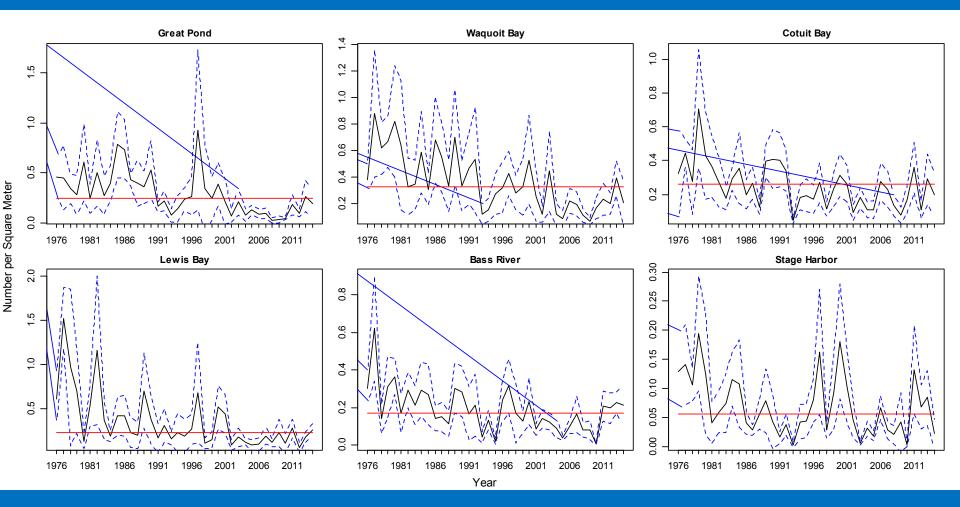






Seine Survey Results, 1976 – 2014.





End Products / Goals

In 1988, MA DMF scientists contributed to the first fishery management plan for winter flounder.

DMF has an active role in most stock assessments and management for this and other species.

Massachusetts' waters support the largest biomass of this species in the US.

Fisheries science work in MA is critical to the proper management of this species.

MANY Thanks to: Former and Present Supporters of Fisheries Field Research at the MA Division of Marine Fisheries.

This is a very long list but particular thanks is due to these present and former co-workers.

Arnold Howe, Phil Coates, Tom Currier,
David Pierce, Michael Armstrong, Steven Correia, Jeremy King and Matthew
Camisa and Mark Szymanski.

Winter Flounder - stratified mean number per tow at length. MDMF Spring survey 1978 - 2014, Regions 1-3.

